DIX RIVER WATERSHED STAKEHOLDER MEETING

May 4, 2021

3:00-4:30 PM

Boyle Co Ext Office



AGENDA

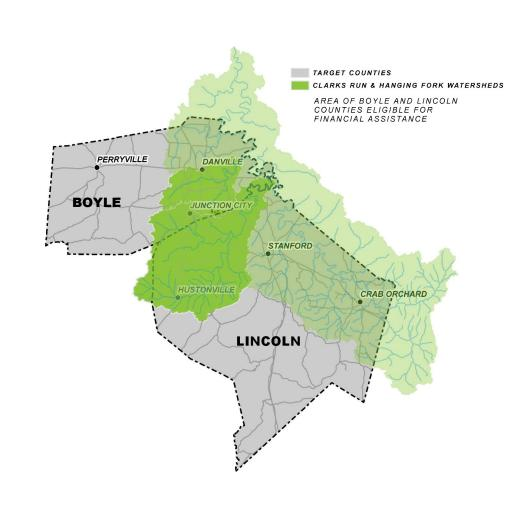
- 1. Announcements (5 min)
- 2. Stakeholder Led WQ Mini Grants (5 min)
- 3. Stakeholder Mapping (20 min)
- 4. Project Brainstorm (30 min)

 Random Word Generator
- 5. Project Story Map (25 min)
- 6. Summarize and Close (5 min)

RIPARIAN BUFFER GRANTS

APPLICATION DEADLINE EXTENDED

- Up to \$2,000, due May 31st
- Eligible area Clarks Run and Hanging Fork Watersheds
- 2 projects approved in Boyle County to-date
- Public/Community projects
- Private property/backyard stream projects
- Ag projects in conjunction with livestock exclusion, etc.

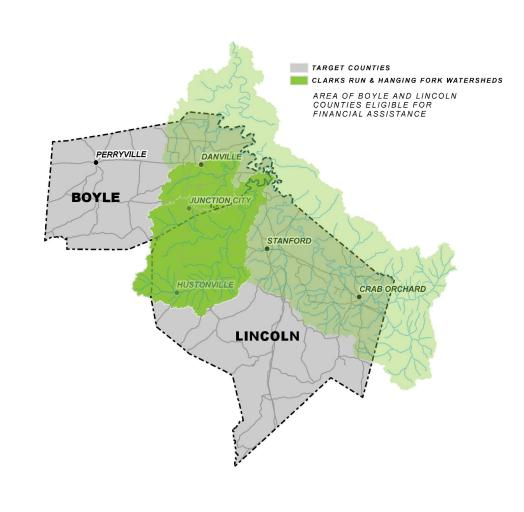


SEPTIC CARE WORKSHOPS

COMING IN JUNE 2021

- Eligible area Clarks Run and Hanging Fork Watersheds
- Boyle County Virtual (Sat in June)
- Lincoln County In-Person
- Pumpout and Septic Repair Program Applications will be available





EDUCATION MATERIALS

WATERSHED IMPROVEMENT PROGRAM UPDATES

Student Packets

Water Quality Student Packets still available for virtual and in-person classrooms and events (PreK-6th Grade)



Watershed Education

Connecting Community and Water site available for watershedbased education for the whole family



FARMER TO FARMER VIDEOS

BLUEGRASS GREENSOURCE presents

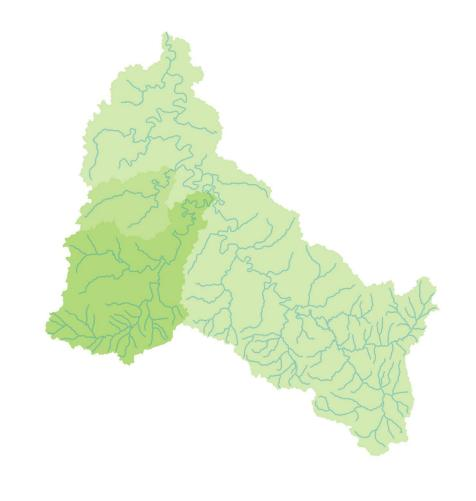


WATER QUALITY MINI GRANTS

STAKEHOLDER LED WATERSHED IMPROVEMENT

Dix River Watershed

- Available to stakeholder group participants
- 5 x \$5,000 projects with 20% match
- Seed money across the watersheds to spark community wide participation and ownership of the watershed improvement program



PROJECT IDEAS

- Watershed Watch engagement and outreach campaign
- Sampler training initiative
- Kayak/boat launches or access points to streams
- Tourism/recreation water trails or walks
- Water quality sampling/outreach in problem area

- Plantings or stream restoration project
- Litter project or large scale cleanup
- Ag conservation project to connect Farmer-to-Farmer initiative
- Watershed Festival
- Support exiting organization or work
- Green infrastructure project

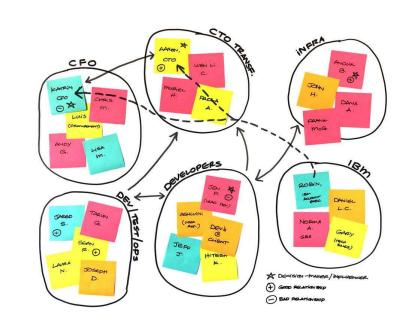


STAKEHOLDER MAPPING ACTIVITY

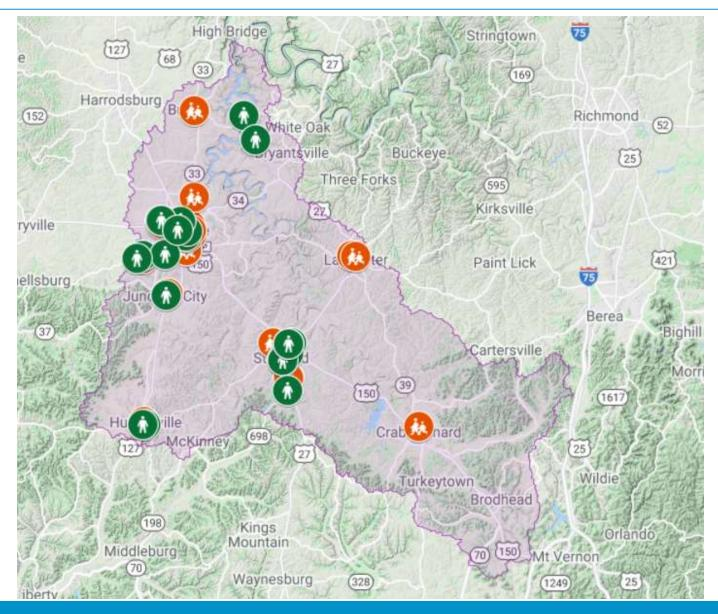
STAKEHOLDER MAPPING

MAKING CONNECTIONS

- Write your name and organization/affiliation on sticky note
- Add your sticky note to the white board
- As you see connections or similarities with other stakeholders place your sticky note accordingly
- Who is missing?



STAKEHOLDER MAP



RANDOM WORD GENERATOR

PROJECT BRAINSTORMING

RANDOM WORD GENERATOR

- Use the link in the email to access the random word generator on your phone: https://randomwordgenerator.com/
- We will work with 5 words at a time to develop project ideas through word association
- Ex: wound, fault, grass, **threat**, miserable
 - Invasive species are one of the most common issues that threaten buffers and restoration projects
 - Why don't we have an event where we meet at a park and do large scale invasive species cleanup? We could use grant money to buy tools, hire a company to help, recruit volunteers
- We'll go through several rounds to keep creative juices flowing!

BRAINSTORMING CONT...

WHAT DID WE MISS?

Other Project Ideas ...

PROJECT MAPPING

PROJECT STORY MAP

REFINING PROJECT IDEAS

- Take our project concepts to the map
- Think through the 5Ws
 - 1. Who stakeholder that is leading the project
 - 2. What title of the project / what is it
 - 3. When time of year / season it would work best
 - 4. Where use the story map
 - 5. Why briefly touch on the project's importance
- Use our next meeting to work through HOW!

THANK YOU

- Next Meeting November 2021
- Summer Meet and Greet
- WQ Mini Grant applications will be ready by our next meeting – start making connections!
- Closing thoughts/comments
- Thank you to David McGrade for his help this Spring!

QUESTIONS/CONTACT

Lindsie Nicholas, P.E.

Watershed Coordinator Bluegrass Greensource 835 National Ave, Lexington, KY lindsie@bggreensource.org 859-266-1572



LINDSIE NICHOLAS, P.E.

WATERSHED COORDINATOR

Lindsie@bgGreensource.org

BGGREENSOURCE.ORG 859-266-1572







